

# Introduction to ESA toolboxes

### Fabrizio Ramoino

**NRSCC** 

ESA-MOST China Dragon 4 Cooperation

**2019 ADVANCED INTERNATIONAL TRAINING COURSE IN LAND REMOTE SENSING** 中欧科技合作"龙计划"第四期 **2019**年陆地遥感高级培训班







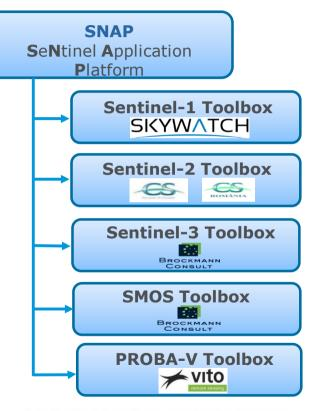


*Download it at step.esa.int* 

- ✓ Free and open source software
- ✓ Common Java core framework
- ✓ Joint development of SNAP platform for Sentinel and other toolboxes
- ✓ Interchangeable Java/Python plugins
- ✓ Portable engine to Cloud infrastructure
- User friendly: single installation, intuitive GUI, online help, tutorials, active user forum

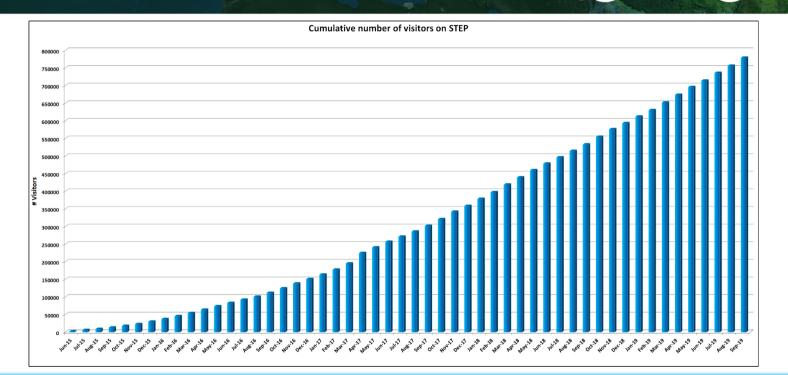
2019 ADVANCED INTERNATIONAL TRAINING COURSE IN LAND REMOTE SENSING 18–23 November 2019 | Chongqing, P.R. China





中欧科技合作"龙计划"第四期 2019年陆地遥感高级培训班 培训时间:2019年11月18日-23日 主办方:重庆大学

# SNAP downloads & STEP visits



STEP website exceeded 775.000 visit sessions from June 2015 until today

2019 ADVANCED INTERNATIONAL TRAINING COURSE IN LAND REMOTE SENSING 18-23 November 2019 | Chongqing, P.R. China



· eesa

NRSCC

# SNAP & SAR (Sentinel-1 Toolbox)





Main features: Absolute calibration, Multilooking, Speckle filtering, Precise orbits handlingCoregistration of detected and complex productsFull support of Sentinel-1 TOPS interferometry, debursting, slice assemblyTerrain CorrectionSAR simulation and Layover and shadow masksApplications: oil spill detection, ship detection, wind field estimation etc.Fully integrated and featured InSAR tools for Stripmap and Zero-Doppler focused dataCompatibility with PolSARpro Toolbox (Reader, Writer)Integrated Export to SNAPHU (interferometric phase unwrapping) and STAMPS (PS InSAR)



# Sentinel-1 characteristics

### Main features:

- → C-band (5.4 GHz) SAR
- $\rightarrow$  Daily coverage of high priority areas
- → Bi-weekly global coverage
- → 12 days repeat cycle (6 days with both Sentinels 1A and 1B operational)
- $\rightarrow$  7 years design life time (consumables for 12 years)

### **Applications:**

- → Ice and marine/land monitoring
- → Mapping in support of humanitarian aid in crisis situations





NRSCC

eesa

# Sentinel-1A & B data

# **WRSCC Cesa**

#### **Available products**

- Level 0 (L0-RAW)
- Level 1 Ground Range, Multi-Look, Detected Medium Resolution (L1-GRDM) and High Resolution (L1-GRDH)
- Level 1 Single-Look Complex (L1-SLC)
- Level 2 Ocean (L2-OCN)

### 2018



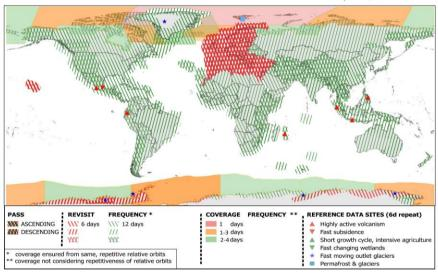
1,304,078 published products
(2.3 PB)

 3,282,679 published products from start of Ops to the end Y2018 (~5.8 PB)

.-SLC)

#### Sentinel-1 Constellation Observation Scenario: Revisit & Coverage Frequency







# SNAP & Optical HR (Sentinel-2 Toolbox)





















Sentinel-2

ALOS AVNIR

RapidEve

Kompsat

Ikonos Worldview

### Main features:

- Sen2Cor and i-Cor for Atmospheric Correction
- L2B **biophysical processor** (LAI, fAPAR, ...)
- Reflectance to Radiance Processor

### **Radiometric Indices**

- ✓ Vegetation indices: DVI, RVI, PVI, IPVI, WDVI, TNDVI, GNDVI, GEMI, ARVI, NDI45, MTCI, MCARI, REIP, S2REP, IRECI, PSSRa
- ✓ Soil indices: SAVI, TSAVI, MSAVI, MSAVI2, BI, BI2, RI, CI
- Water indices: NDWI, NDWI2, MNDWI, NDPI, NDTI  $\checkmark$
- IdePix Processor: pixel classification  $\geq$ 
  - **OTB tools:** Pansharpening, Rasterization, Segmentation, ...

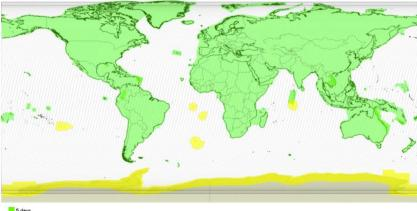


# Sentinel-2 characteristics

Optical mission for the monitoring of land and coastal regions

### Main features:

- → Constellation of two satellites (Sentinel-2A and Sentinel-2B)
- → Multi-Spectral Instrument (MSI)
- $\rightarrow$  Polar, sun-synchronous orbit at 786km and LTDN 10h30
- $\rightarrow$  10 days repeat cycle (5 days with both Sentinels 2A and 2B operational)
- → Swath of 290km



5 days 10 days

2019 ADVANCED INTERNATIONAL TRAINING COURSE IN LAND REMOTE SENSING 18–23 November 2019 | Chongqing, P.R. China





Sentinel-1

l andsat 8

L7 ETM+

10000


13000

2400

12

1900

Wavelength (nm)



NRSCC

Comparison of Landsat 7 and 8 bands with Sentinel-2

1400

900

· eesa

# Sentinel-2 products

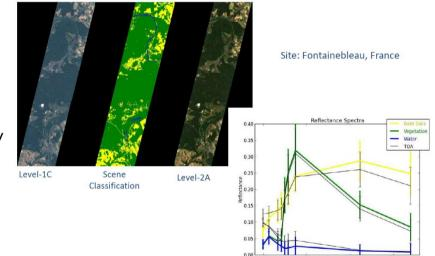
SENTINEL-2 products available for users (either generated by the ground segment or by the SNAP) are:

### Level-1C

- > Top-Of-Atmosphere reflectances in cartographic geometry
- Systematic generation and online distribution
- > ~600MB (each 100km x 100km)

### Level-2A

- > Bottom-Of-Atmosphere reflectances in cartographic geometry
- Systematic and on-User side (using SNAP)
- ~600MB (each 100km x 100km)



NRSCC

Products are a compilation of elementary granules of fixed size, along with a single orbit. A granule is the minimum indivisible partition of a product (containing all possible spectral bands).

For Level-1C and Level-2A, the granules, also called tiles, are 100x100 km<sup>2</sup> ortho-images in UTM/WGS84 projection.

2019 ADVANCED INTERNATIONAL TRAINING COURSE IN LAND REMOTE SENSING 18-23 November 2019 | Chongqing, P.R. China



· eesa

Wavelength [um

## Sentinel-2 applications






*Agriculture, Forests & Carbon, Vegetation monitoring* 




Emergency management



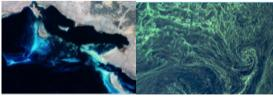
2019 ADVANCED INTERNATIONAL TRAINING COURSE IN LAND REMOTE SENSING 18–23 November 2019 | Chongqing, P.R. China



Land cover classification, high resolution layers & change



Glaciers & Ice



Water quality

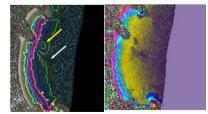




Regional to Urban Applications



*Global Land use* & change



Coastal zones/bathymetry 中欧科技合作"龙计划"第四期 2019年陆地遥感高级培训班 <sup>培训时间:2019年11月18日-23日 主办方:重庆大学</sup>

# SNAP & Optical/Thermal MR (S3 Toolbox)





### Main features:

- Visualizing spectrum of pixels
- Uncertainty visualization and propagation of uncertainty in BandMaths
- Pixel extraction tool
- Specific sensor processors:
  - ✓ S3 OLCI Radiometry, S3 SLSTR PDU stitching
  - ✓ AATSR/SLSTR Regridding
  - ✓ Performs radiometric corrections on MERIS
- > Optical water type classification based on atmospherically corrected reflectances
- FU (Forel-Ule) Classification used to derive the hue angle and FU value
- IdePix Processor: pixel classification
- > FLH (Fluorescence Line Height) / MCI (Maximum Chlorophyll Index) retrieval
- FUB/WeW processor

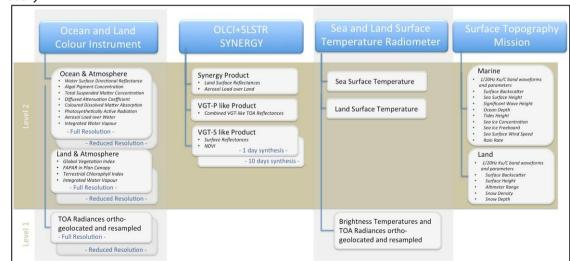


# Sentinel-3 products



Sentinel-3 is an ocean and land mission and provides data continuity for the ERS, ENVISAT and SPOT-VGT satellites. SENTINEL-3 makes use of multiple sensing instruments to accomplish its objectives:

- > SLSTR (Sea and Land Surface Temperature Radiometer)
- > OLCI (Ocean and Land Colour Instrument)
- > SRAL (SAR Altimeter)
- > DORIS (Doppler Orbitography and Radiopositioning Integrated by Satellite)
- > MWR (Microwave Radiometer)



2019 ADVANCED INTERNATIONAL TRAINING COURSE IN LAND REMOTE SENSING 18–23 November 2019 | Chongqing, P.R. China

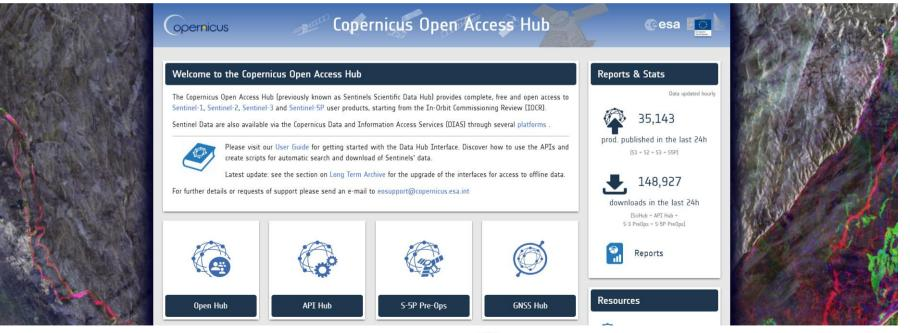


# Access to Sentinels data



The Copernicus Open Access Hub provides complete, free and open access to Sentinel-1, Sentinel-2 and Sentinel-3 user products.

### Go to https://scihub.copernicus.eu/

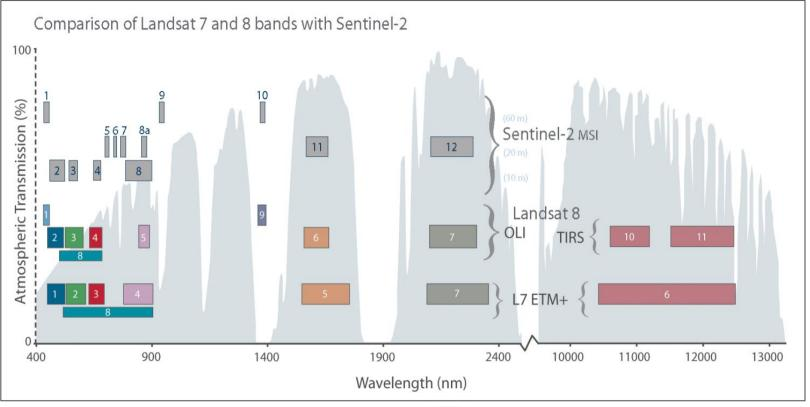


2019 ADVANCED INTERNATIONAL TRAINING COURSE IN LAND REMOTE SENSING 18-23 November 2019 | Chongqing, P.R. China



中欧科技合作"龙计划"第四期 2019年陆地遥感高级培训班 培训时间:2019年11月18日-23日 主办方:重庆大学

# Sentinel-2 spectral bands





· eesa

NRSCC

# Sentinel-2 L2A data overview



**Sen2Cor** is the Atmospheric Correction processor used in the ESA Payload Data Ground Segment to generate S2 L2A data and it is distributed via STEP to be used as SNAP plug-in or via command line.

- ✓ Bottom-of-atmosphere (BOA) reflectances in cartographic geometry (UTM/WGS84)
- ✓ Products additionally include:
  - Scene Classification Map
  - Water Vapor Map
  - Aerosols Optical Thickness Map
- ✓ Algorithm includes:
  - Cloud and cloud shadow detection
  - Cirrus detection and correction
  - Slope effect correction
  - BRDF effect correction

Beyond Sen2Cor, Sentinel-2 data can be atmospherically corrected using others processors:

- MAJA (developed by CESBIO/CNES)
- i-COR (developed by VITO)
- CorA (developed by Brockmann Consult)
- LaSRC (developed by NASA GSFC/USA)



# Sentinel-2 L2A data overview



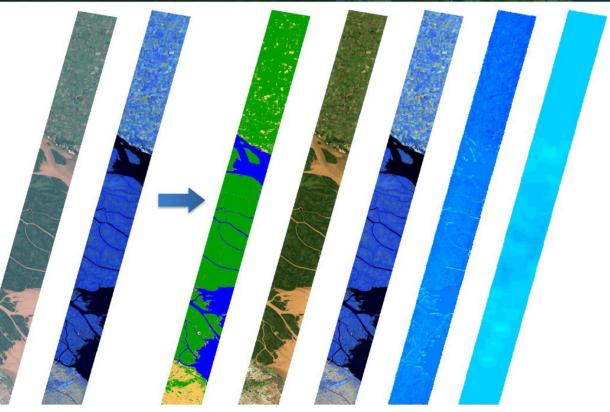
From left to right:

### Level-1C [TOA]

▶ [RGB] B4-B3-B2
▶ [RGB] B12-B11-B8a

### Level-2A [BOA]

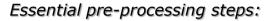
- Scene Classification
- ▶ [RGB] B4-B3-B2
- ▶ [RGB] B12-B11-B8a
- ➤ Water Vapour
- > Aerosols Optical Thickness





中欧科技合作"龙计划"第四期 2019年陆地遥感高级培训班 培训时间:2019年11月18日-23日 主办方:重庆大学

# Sentinel-2 pre-processing



#### Resampling

The S2 products are multi-size

- B2, B3, B4 and B8 @ 10m
- B5, B6, B7, B8A, B11 and B12 @ 20m
- B1, B9 and B10 @ 60m

Needed if the user wants to combine bands with different spatial resolution

#### Subset (spatially/spectrally)

The S2 data are distributed in tiles 100x100 km<sup>2</sup> ortho-images in UTM/WGS84 projection.

Needed if the AOI covers a portion of the S2 scene or if only a subset of bands are useful in the next step (this will reduce the computation time)

#### Re-projection

If the AOI covers more than one S2 tile in different UTM zones the user needs to re-project in a common CRS before to mosaic them.

If the user wants to merge different data sources projected in different CRS.

To export the view in KMZ and visualise your output in Google Earth.



NRSCC

**·eesa** 

# Practical on Sentinel-2 data using SNAP

### 1) Overview of Sentinel-2 data

- ✓ Spectral bands
- ✓ Level 1C & 2A products intercomparison
- ✓ Pre-processing steps
- ✓ Graph builder
- 2) Burned area estimation
  - ✓ Normalized Burn Ratio (NBR) calculation
  - ✓ Burn severity estimation

### 3) Water change detection

- ✓ Second Normalized Difference Water Index (NDWI-2) calculation
- ✓ Sentinel Water Mask (SWM) calculation
- ✓ Create water mask based on NDWI2 and SWM
- ✓ Water change detection



 $\cdot eesa$ 

NRSCC