


香港中文大學太空與地球信息科學研究所

INSTITUTE OF SPACE & EARTH INFORMATION SCIENCE CUHK

Homepage of our Group: <u>https://urbanwetlandrs.com</u>

A SMALL-PATCHED CONVOLUTIONAL NEURAL NETWORK FOR MANGROVE MAPPING AT SPECIES LEVEL USING HIGH RESOLUTION REMOTE SENSING IMAGE Luoma WAN^a, Hongsheng ZHANG^{a,b,*}, Guanghui LIN^c, Hui LIN^{a,b,d}

^aInstitute of Space and Earth Information Science, The Chinese University of Hong Kong, Shatin, New Territories, Hong Kong; ^bShenzhen Research Institute, The Chinese University of Hong Kong, Shenzhen, China; ^cMinistry of Education Key Laboratory for Earth System Modeling, Department of Earth System Science, Tsinghua University, Beijing, China; ^dDepartment of Geography and Resource Management, The Chinese University of Hong Kong, Shatin, New Territories, Hong Kong;

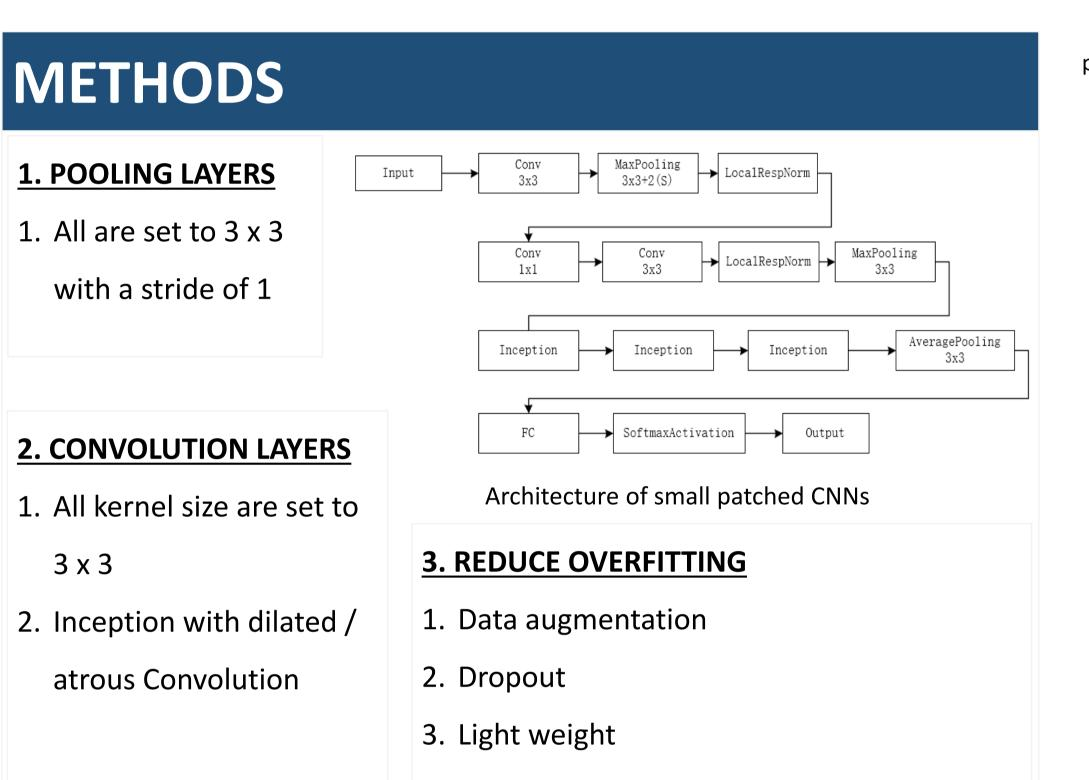


mangrove forests is proposed to overcome the difficulties in the applicability of mangrove species mapping using conventional CNNs with fixed and large input. Compared to the features of grey level co-occurrence matrix with support vector machine, our proposed CNN shows better performance in classification accuracy.

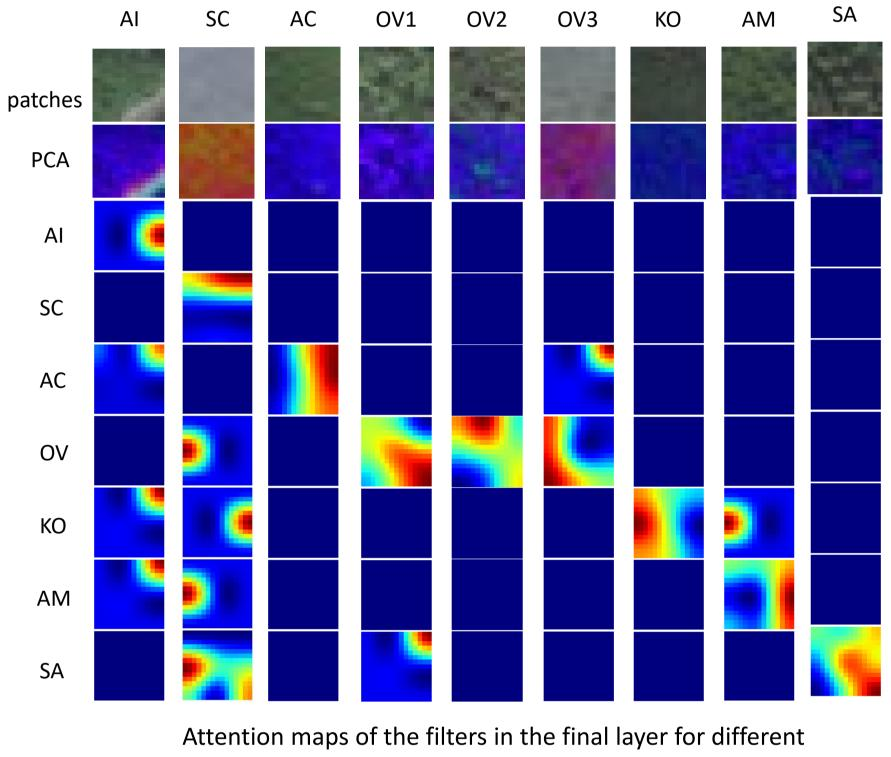
INTRODUCTION

Mangrove forests are the most productive ecosystems in the world with providing essential and unique ecological goods and services to human beings and adjacent systems including coastline and flood protection, shrimp farming and habitat provision for various terrestrial, estuarine and marine species. Mangrove forests monitoring at species level can help understand their structure and dynamics, and then offer guidance for the management, such as conservation, assessment of mangrove reconstruction, and invasive species monitoring etc.

Field survey and dominant samples, AI= Acanthus ilicifolius, SC= Sonneratia caseolaris, AC= Aegiceras corniculatum, KO= Kandelia obovate, AM= Avicennia marina, SA= Sonneratia apetala, OV*=other vegetation (non-mangrove)



Visualization of first conv layer (only 64 filters were listed) in the small patched CNNs

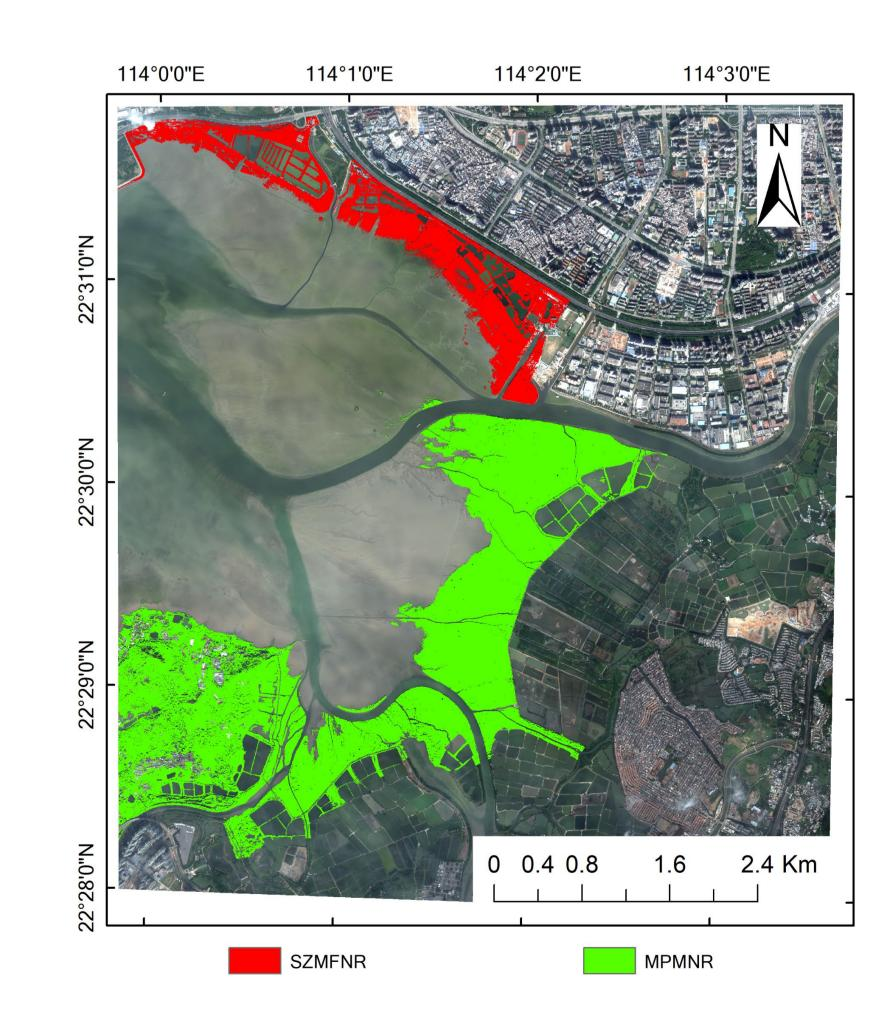


mangrove species

Remote sensing images with high resolution offer a cost-efficient way with more detailed spatial information for mangrove monitoring over a large scale. The spectral similarity of mangrove and associate species, unclear zonation boundaries, and vast variance of inter-class make it challenging only with the designed texture features. Compared to conventional texture metrics, CNNs show great advantages in abstract features extraction which are robust and effective for mapping.

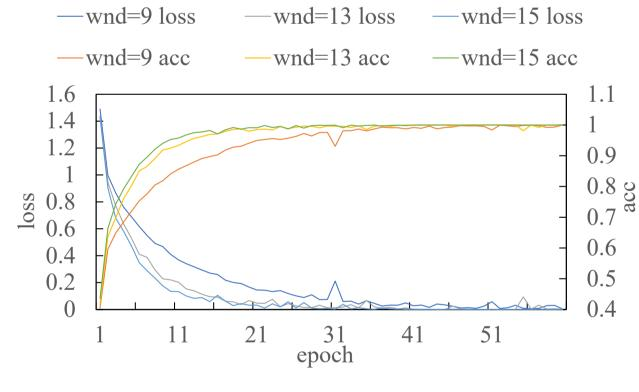
OBJECTIVE

- 1. To apply CNNs to mangrove mapping at species level, a novel CNNs is designed to solve the need of smaller input patch in conventional CNNs for mangrove species classification;
- 2. To investigate the ability of CNNs in feature representation of mangrove.




RESULTS

1. Select patch size



Patch size selection

2. Comparison



Good eNet

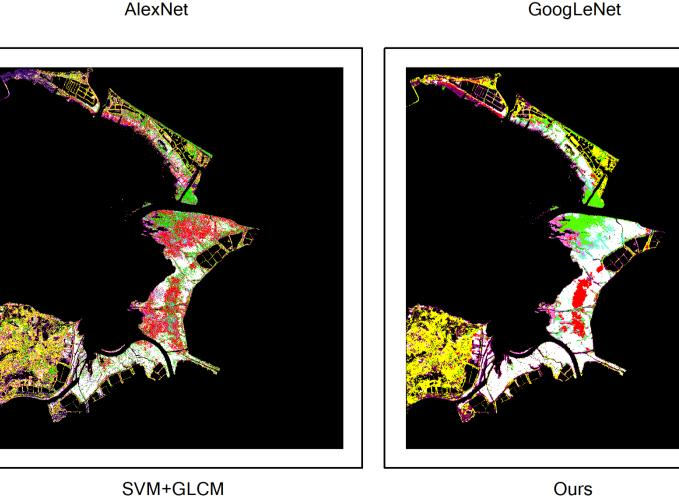
DISCUSSION

- 1. High classification accuracy for CNNs does not mean better result. The effect of dilation is very clear for AlexNet, since severe overlap happens between adjacent patches. The effect of 'dilation' can also be found in texture extraction when the moving window was set to be larger. 2. For GoogLeNet, the effect of noise rather than dilation is due to valid
- information loss.

CONCLUSIONS

- 1. the small patched CNNs can give an acceptable classification than the result with handcrafted features;
- 2. Because of the characteristic of small patch for input, the stripe region can be well detected;
- 3. The multi-scale feature extractor helps with the fragmentation reduce.
- 4. our model can capture many distinguished low-level features including
- colours, dot patterns and directionalities, and high-level statistical features.

A WorldView 2 image (true color) of Study site - DeepBay with two famous mangrove reservation zones, Shenzhen Mangrove Forest Nature Reserve (SZMFNR) and Mai Po Marshes Nature Reserve (MPMNR).



Mangrove species classification using different methods

Classification accuracy for different methods

	AlexNet	GoogLeNet	SVM+GLCM	Ours
Overall accuracy	99.52%	17.17%	65.34%	98.81%
Kappa Coefficient	0.9944	0.0295	0.5952	0.986064

REFERENCES

- [1] L. Wang, W. P. Sousa, and P. Gong, "Integration of object-based and pixel-based classification for mapping mangroves with IKONOS imagery," International Journal of Remote Sensing, vol. 25, pp. 5655-5668, Dec 2004.
- [2] C. Kuenzer, A. Bluemel, S. Gebhardt, T. V. Quoc, and S. Dech, "Remote Sensing of Mangrove Ecosystems: A Review," Remote Sensing, vol. 3, pp. 878-928, May 2011.
- [3] T. Wang, H. Zhang, H. Lin, and C. Fang, "Textural–Spectral Feature-Based Species Classification of Mangroves in Mai Po Nature Reserve from Worldview-3 Imagery," Remote Sensing, vol. 8, p. 24, 2015.
- [4] S. W. Myint, C. P. Giri, W. Le, Z. L. Zhu, and S. C. Gillette, "Identifying mangrove species and their surrounding land use and land cover classes using an object-oriented approach with a lacunarity spatial measure," Giscience & Remote Sensing, vol. 45, pp. 188-208, Apr-Jun 2008.
- [5] G. Neukermans, F. Dahdouh-Guebas, J. G. Kairo, and N. Koedam, "Mangrove species and stand mapping in Gazi Bay (Kenya) using Quickbird satellite imagery," Journal of Spatial Science, vol. 53, pp. 75-86, 2008.
- [6] M. D. Zeiler and R. Fergus, "Visualizing and understanding convolutional networks," in European conference on computer vision, 2014, pp. 818-833.
- [7] M. M. Jia, Y. Z. Zhang, Z. M. Wang, K. S. Song, and C. Y. Ren, "Mapping the distribution of mangrove species in the Core Zone of Mai Po Marshes Nature Reserve, Hong Kong, using hyperspectral data and high-resolution data," International Journal of Applied Earth Observation and Geoinformation, vol. 33, pp. 226-231, Dec 2014.
- [8] C. Szegedy, W. Liu, Y. Jia, P. Sermanet, S. Reed, D. Anguelov, et al., "Going deeper with convolutions," 2015.
- [9] K. Simonyan and A. Zisserman, "Very deep convolutional networks for large-scale image recognition," arXiv preprint arXiv:1409.1556, 2014.